



GEOGRAPHY HIGHER LEVEL AND STANDARD LEVEL PAPER 2 – RESOURCES BOOKLET

Wednesday 9 May 2007 (morning)

INSTRUCTIONS TO CANDIDATES

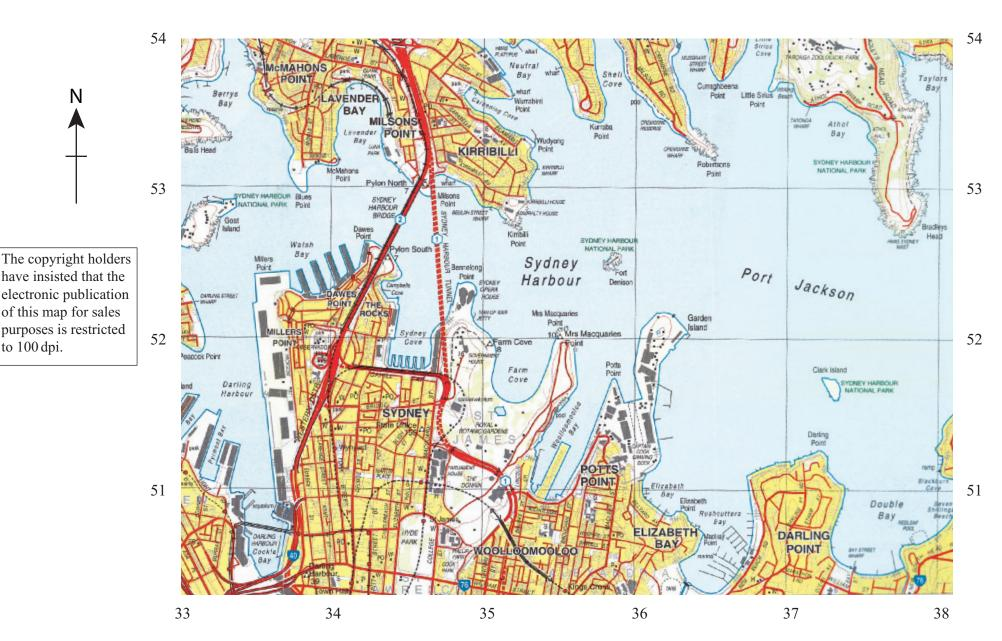
- Do not open this resources booklet until instructed to do so.
- Use the resources as appropriate to the questions in paper 2.

C11. Topographic mapping

The map extract below and the oblique aerial photograph opposite show part of the city of Sydney, the largest city in Australia with a population of four million.

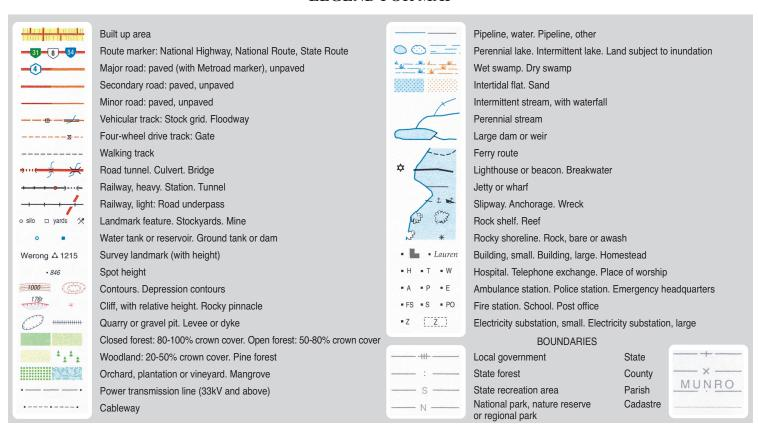
-2-

Sydney is the main financial, transport, trade and cultural centre of Australia. It is located on the Parramatta River, which provides the largest natural harbour in the world.



[Source: © Department of Lands, Panorama Avenue, Bathurst 2795] www.lands.nsw.gov.au

LEGEND FOR MAP



SCALE FOR MAP 1:25 000

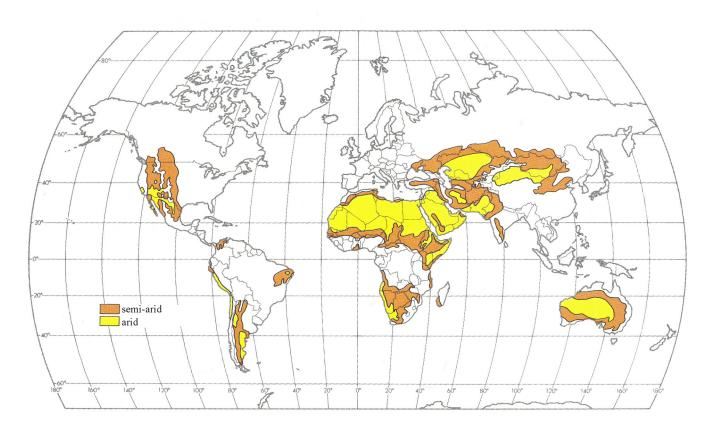
CONTOUR INTERVAL 10 METRES



[Source: © Department of Lands, Panorama Avenue, Bathurst 2795]

A3. Arid environments and their management

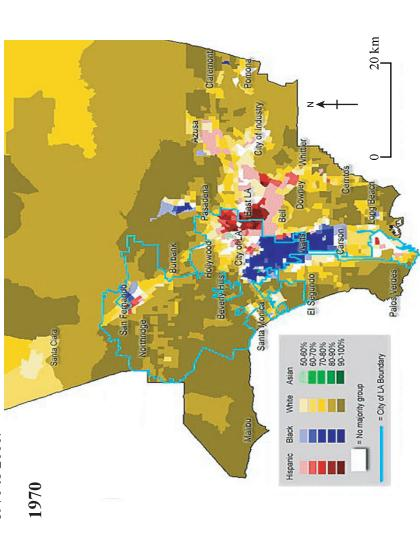
(b) The map shows the locations of the world's major arid and semi-arid environments.

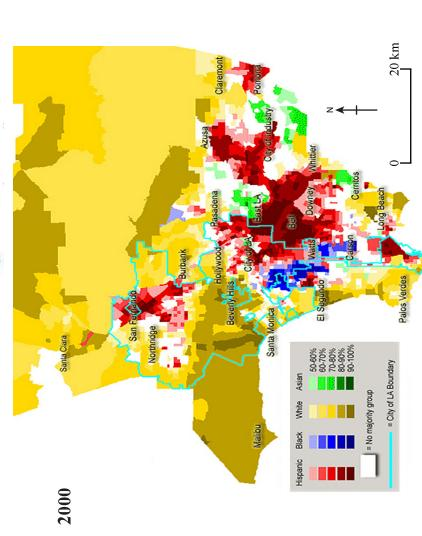


[Source: Introduction to Geography, Getis, Getis and Fellmann (1998), McGraw-Hill]

2207-5204 **Turn over**

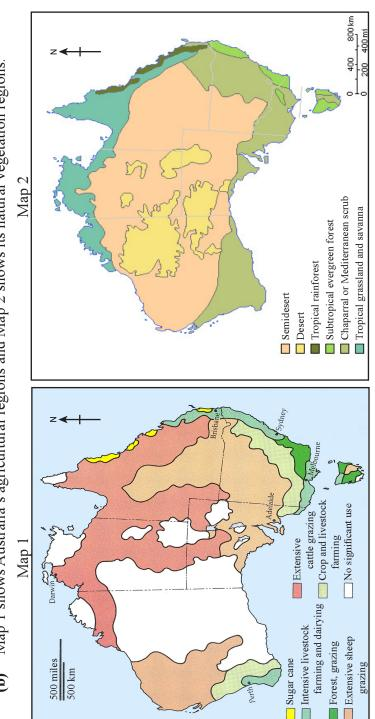
The maps show the ethnic composition in Los Angeles County, USA from 1970 to 2000. (b)





B7. Contemporary issues in geographical regions

Map 1 shows Australia's agricultural regions and Map 2 shows its natural vegetation regions. (p)



B10. Globalization

(b) The map shows the current worldwide distribution of McDonald's restaurants.

